#### OFFICIAL

# **2023 ANNUAL NEWSLETTER**



# **Central Victorian Mineral Springs GMA**

## Groundwater management

The Central Victorian Mineral Springs Groundwater Management Area (GMA) extends from Daylesford and Woodend on the Great Dividing Range in the south, to Cairn Curran Reservoir and Lake Eppalock in the north.

Groundwater in the area is highly valued. It is shared between the environment, domestic and stock users, irrigated agriculture, commercial users and growing urban communities.

The region is unique because of naturally occurring carbonated mineral water springs that have long been valued for health benefits, commercial bottling and tourism.

Groundwater resources in the area are managed under the *Central Victorian Mineral Springs GMA Local Management Plan* (the Plan), which was endorsed by Goulburn-Murray Water (GMW) in July 2013.

## Groundwater licence volume and use

The total groundwater licence entitlement volume (licence volume) in the GMA in 2022/23 was 5,201.3 megalitres per year (ML/yr) (Table 1).

Management zone	Zone cap/ PCV (ML/yr)	Licence volume (ML/yr)	Recorded use (ML)	
Campaspe Zone (1120)	1,150.0	1,138.8	153.7	
Coliban Zone (1121)	2,144.0	1,334.5	372.9	
Loddon Zone (1122)	2,730.0	2,728.0	563.5	
Total	6,024.0	5,201.3	1,090.1	

Table 1. L	icence	volume	use and	limits	for	2022/23
		voiume,	use unu	mmus	101	2022/23

Recorded use in the GMA was 1,090.1 ML in 2022/23, or 21 per cent of the total licence volume. This is 132.1 ML less than the volume used in 2021/22 (Figure 1).

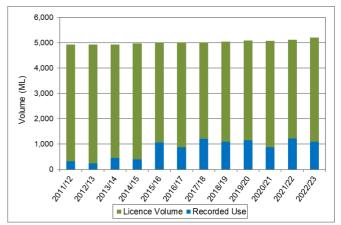


Figure 1. Recorded groundwater extractions

## Licence transfers

The Plan allows groundwater licence holders to temporarily or permanently transfer licence volume. Transferring (or trading) enables the development of new opportunities and provides licence holders with greater flexibility to manage production in response to seasonal demands or climatic conditions.

One temporary transfer of 10 ML occurred within the Loddon Zone during the 2022/23 water year.

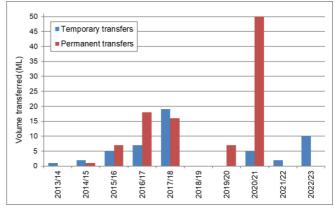


Figure 2. Annual licence transfer activity

September 2023; A4653788

# **Groundwater salinity**

Upon request, GMW can supply groundwater users with a groundwater sampling kit (including sample bottle, instructions and reply-paid envelope) so that groundwater salinity can be measured and recorded. There were no requests for sample kits in 2021/22.

## **Groundwater levels**

The Department of Energy, Environment and Climate Action (DEECA), in partnership with GMW, monitored 27 state observation bores located across

the GMA.

Hydrographs, which show the change in groundwater level over time, are presented here for key bores in each management zone – refer Figures 3, 4 and 5.

Groundwater monitoring indicates that levels are responsive to climate, i.e., declining during dry periods and recovering during periods of higher rainfall. Groundwater levels for many locations in 2022/23 were the shallowest on record as a result of high rainfalls during Spring 2022.

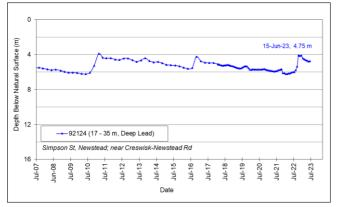


Figure 3. Groundwater level monitoring site in the Loddon Zone, at Newstead

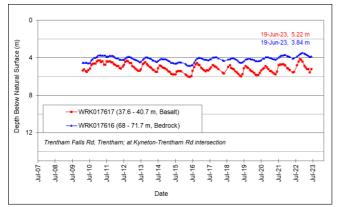


Figure 4. Groundwater level monitoring site in the Coliban Zone, at Trentham

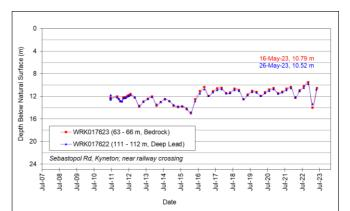


Figure 5. Groundwater level monitoring site in the Campaspe Zone, at Kyneton

GMW will continue groundwater level monitoring to assist with future resource management decisions.

# **Mineral springs**

Mineral springs reserves, including at Hepburn (Figure 6), are maintained by local land managers (e.g., Hepburn Shire Council), not GMW. For more information about the mineral springs, refer to the *Victorian Mineral Springs Strategic Masterplan* 2015-2024.



Figure 6. Hepburn Mineral Springs Reserve

### Licence compliance

In 2022/23, there were no prosecutions or convictions relating to groundwater matters in the GMA.

GMW has a zero-tolerance approach to unauthorised take of non-urban water. Relevant actions, if required, are taken in accordance with GMW's Risk-Based Compliance and Enforcement Framework.

Please visit <u>www.gmwater.com.au/compliance</u> for more information.

### **Plan review**

Each year, GMW considers the need for any amendments to the Plan. No amendments were considered necessary in 2022/23. Any suggestions for how the Plan might be improved can be submitted to GMW at any time.

September 2023; A4653788